# Episodic Upwelling of Zooplankton within a Bowhead Whale Feeding Area near Barrow, AK

Carin J. Ashjian

Department of Biology, MS#33, Woods Hole Oceanographic Institution Woods Hole, MA 02543 phone: (508) 289-3457 fax: (508) 457-2169 email: cashjian@whoi.edu

Robert G. Campbell Graduate School of Oceanography, University of Rode Island South Ferry Rd., Narragansett, RI 02882 phone: (401) 874-6692 fax: (401) 874-6853 email: <u>campbell@gso.uri.edu</u>

Stephen R. Okkonen Box 1025, Kasilof, Alaska 99610 phone: (907) 283-3234 fax: (907) 283-3234 email: <u>okkonen@alaska.net</u>

Kathleen M. Stafford Applied Physical Laboratory, University of Washington 1013 NE 40<sup>th</sup> St., Box 355640, Seattle, WA 98105-6698 phone: (206) 685-8617 fax: (206) 221-6771 email: <u>stafford@apl.washington.edu</u>

Award Number: N00014-08-1-0311

## LONG-TERM GOALS

Our long term goals are to understand (1) the biological-physical oceanographic characteristics and mechanisms on the shelf near Barrow, AK that together produce a favorable feeding environment for the bowhead whale there and (2) the potential impact of climate change, particularly the ongoing reduction in sea ice and variability in Pacific Water presence near Barrow, on this feeding environment. This region is a critical feeding area for migrating bowhead whales, particularly during the fall migration (e.g., Lowry et al., 2004). Results from biophysical sampling conducted during August-September 2005- 2009 demonstrated that the oceanography of the shelf is complex, dynamic, and highly variable and that advection is closely coupled to the direction and magnitude of the winds. In addition, oceanographic and atmospheric conditions impact the composition, distribution, and availability of plankton prey for the bowhead whale. Assessment and understanding of interannual and longer-term variability in the physical mechanisms influencing ocean conditions and the resulting distribution and abundance of plankton on the shelf are necessary to predict potential impacts of climate change.

#### **OBJECTIVES**

Our objectives are to explicitly identify and document the occurrence, frequency, and persistence of wind-driven shelf-slope exchange events of water and plankton at the Barrow Canyon and the Beaufort shelf breaks during the summer and early fall in association with the presence of ice cover, water column stratification, and the presence of bowhead whales and to further document short-term and

interannual variability in the ocean system and how this variability is associated with changes in climate and ice.

## APPROACH

This project is a partnership between the academic PIs listed above (Ashjian, Campbell, Okkonen, and Stafford), collaborators at Oregon State University (B. Sherr and E. Sherr), a collaborator at NOAA (S. Moore), and a collaborator at the North Slope Borough Department of Wildlife Management (C. George).

The objectives are being addressed through three main field approaches: Boat Based Oceanographic Sampling (Task 1), Year-Long Oceanographic Moorings (Task 2), and Bowhead Whale Prey Analysis (Task 3). Data analysis and presentation of results (Task 4) and Outreach (Task 5) are accomplished simultaneously with the three work approaches. Our work plans for the next year are to complete data analysis and synthesize the results.

## WORK COMPLETED

Boat-based oceanographic sampling was conducted from August 17 – August 30, 2009 using the *R/V Annika Marie*. Surveying was conducted primarily across three, two of which were surveyed twice and one that was surveyed once, that were established during 2005 and 2006 as good indicators of the hydrographic and biological/chemical conditions on the shelf and in adjacent Barrow Canyon (Fig. 1). Continuous sampling was conducted on the outward leg of each transect using a towed vertically profiling Acrobat vehicle equipped with CTD, optical backscatter sensor, and chlorophyll and CDOM fluorometers and using a towed Teledyne/RDI 300 kHz acoustic Doppler current profiler (ADCP). On the inbound leg of each transect, directed sampling using CTD, Nisken bottles, and plankton nets was conducted a locations selected on the basis of hydrographic and biological features (e.g., fronts, chlorophyll maxima) identified in sections described from the outbound leg data. Water for nutrient and chlorophyll a concentrations and for flow cytometry analysis was collected using Nisken bottles. Mesozooplankton were collected using oblique tows with a ring net equipped with 500 µm mesh nets and a 0.25 m Tucker trawl equipped with 333 µm and 500 µm mesh nets. Both net types also were equipped with a time-depth recorder and flow meters to estimate the volume of water filtered. Marine mammal, and to the extent possible, bird locations were enumerated. Altogether 41 stations were conducted during ~57 hours on the water over 5 days.

**Two year long oceanographic moorings**, equipped with acoustic recorders, which had been deployed in August 2008 were recovered on July 29 and August 2, 2009 by personnel on the *USCGC Healy* (Fig. 2). Both moorings were instrumented, bottom to top, with an acoustics recorder to archive marine mammal vocalizations, microcat CT sensor to measure water temperature and salinity, and HOBO ProV2 temperature sensors at 75 m, 50 m, 40 m, 30 m, 25 m, 20 m depths. The eastern mooring was also instrumented with upward-looking Teledyne/RDI 300 kHz ADCP to aid in monitoring the movement of zooplankton between the slope and shelf. Upon recovery, it was found that the upper portions of each mooring string were apparently torn away and the Onset/HOBO temperature sensors attached at 50-m, 40-m, 30-m, 25-m, and 20-m depths were lost. The whale acoustics recorders, microcats, and ADCP were recovered and oceanographic data from these instruments presently are being analyzed. The whale acoustic recorder from the eastern mooring had flooded from the bottom and recorded only 2 weeks of data (the recorder from the western mooring recorded data all year). These data will be substituted by data from a mooring nearby deployed as part of our companion

NOAA/MMS project for analysis purposes. The ADCP from the eastern mooring recorded data only until mid-December because of a faulty battery pack cable. The instruments were serviced and the mooring strings reassembled and then redeployed at the same locations. These moorings will be recovered during summer 2010.

A third, short-term, bottom mounted mooring was deployed by the *R/V Annika Marie* at the edge of Barrow Canyon on August 22 and recovered on September 14. This mooring was instrumented with an upward-looking Teledyne/RDI 300 kHz ADCP and a SeaBird microcat CTD to investigate the relationship between the overlying wind field, shelf currents, particularly upwelling currents, and the presence of zooplankton by using ADCP backscatter as a proxy for zooplankton.

**Bowhead whale prey analysis** is being conducted by C. George on whale stomach contents collected by C. George and local whalers during the IWC sanctioned fall whaling seasons of 2008 and 2009.

#### RESULTS

Ocean temperatures this year were in the middle range of those observed during the 2005-2009 summer field seasons (Fig. 4). The warmest ocean temperatures encountered in Barrow area waters this summer were about 7°C. The freshest surface waters (S $\approx$ 26) were encountered in Barrow Canyon and were likely derived from distant melting sea ice. Significant year-to-year variability in the temperature-salinity characteristics of the waters sampled in this region has been observed over the past five years (2005-2009) (Fig. 4). The 2005 and 2007 surveys encountered very warm Pacific Water, whereas the 2006, 2008, and 2009 surveys encountered much cooler Pacific Water. The presence of extensive sea ice cover in 2006 is reflected in the prevalence of sea ice meltwater.

Winds were low and variable during the first portion of our 2009 field season, precluding upwelling of water and krill along the Beaufort Shelf. However, upwelling favorable winds from the E occurred in late-August, early-September from August 30 -early September. High abundances of krill were collected on the shelf following this period of upwelling winds and extending through the field season until mid-September (sampling conducted during our companion NOAA/MMS funded project). Bowhead whales were present and feeding on the shelf throughout this period. Comparison of ADCP backscatter from the towed system and from the short-term mooring deployed on the edge of Barrow Canyon demonstrated that higher acoustic backscatter, and hence plankton (krill), was observed in 2009 than in 2008. Shelf waters were very turbid during September, likely associated with higher than normal precipitation/runoff occurring in late August and early September. We speculate that the high turbidity/severe light attenuation within the water column may have been a contributing factor to large numbers of krill being caught throughout the water column in early September, since visual avoidance of the net by the krill would have been reduced under the lower light conditions. Alternatively, elevated abundances of krill at Barrow may result from increased transport of krill into the region from the Bering Sea to the south, due either to increased water transport or to increased abundances of krill in the source region. We are investigating these possibilities to explain the increased krill abundances.

Current speeds adjacent to Barrow Canyon were generally greater during late summer 2009 than in late summer 2008 (Fig. 6). Comparison of the 2009 current direction record with the 2009 wind record (Fig. 5) reaffirms the wind-current relationship identified in previous years to show that westward-flowing currents are associated with moderate-to-strong winds from the eastern quadrant. The clearest

signatures of diel vertical migration in the 2009 plot occur during nighttime hours on 10-14 September after a period of upwelling-favorable winds from the east.

Current speed and direction measurements from the year-round mooring (Fig. 7 top left and middle left panels) indicate that flow over the upper continental slope at the eastern mooring location is predominantly to the east and that these eastward-flowing currents are stronger than westward-flowing currents. The bottom left panel depicting relative acoustic backscatter suggests that fewer krill are being carried past the mooring location during November and December than during the preceding months. The bottom right panel shows a five-day subsample of the backscatter record to illustrate the characteristic acoustic backscatter signature of diel vertical migration of zooplankton (inferred to be krill).

The acoustic recorders documented the presence of bowhead and beluga whales, bearded seals, and walrus (Figs. 8 and 9). Preliminary analysis shows that ambient noise levels at low frequencies were ~10 dB lower in spring than in fall and there were seemingly fewer "loud" events (shown by the 95% curve) in spring (Fig. 10). Ambient anomaly spectra show tremendous intra-annual variability (Fig. 11), with highest ambient noise levels at lower frequencies in late fall and early winter and with relatively low values during late winter and spring when the instrument was ice-covered.

## **IMPACT/APPLICATIONS**

Our work will provide a greater understanding of the physical and biological factors that produce a favorable feeding environment for the bowhead whale on the shelf near Barrow.

**Economic Development:** The results of this work will permit educated decisions regarding development of industry, tourism, and commerce in this region by regulators and policy makers. The research is particularly timely given the recent interest in the development of new opportunities for oil drilling and the concern regarding environmental permitting associated with this interest.

**Quality of Life:** The work also will provide greater insight into the potential impact of climate change on the Arctic ecosystem. This is of significance to the quality of life for local Alaskan coastal communities such as Barrow that rely on exploitation of living marine resources for subsistence In addition, the continued documentation of interannual variability of the ocean conditions is of both local (importance to shelf ecosystem) and broader importance since the region near Barrow is a critical juxtaposition of the Chukchi Sea and Beaufort Seas and is where much of the Pacific Water flowing through the Chukchi Sea from Bering Strait enters the Beaufort Sea, either through Barrow Canyon or from more western locations in the Chukchi Sea.

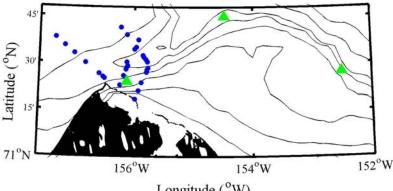
## **RELATED PROJECTS**

This ongoing project is a follow on to a previous National Science Foundation funded project examining "Oceanography, Bowhead Whale Distribution, Climate Variability, and Iñupiat Subsistence Whaling", with PIs including Ashjian, Campbell, George, Moore, Okkonen, Sherr, and Sherr for which fieldwork was conducted in 2005 and 2006. Many of the hypotheses being explored in this project resulted from data collected during the NSF project. The ongoing project also is a companion to a larger, ongoing NOAA (MMS) project "Bowhead Whale Feeding in the Western Beaufort Sea" for which the PIs deployed short-term, shallow oceanographic and year-long marine mammal acoustic recording moorings and conducted additional oceanographic fieldwork during the summer of 2008 and

2009. Additional components of this larger project include aerial surveys of marine mammals/bowhead whales, long-term satellite tagging and short-term suction cup tagging of whales to determine migration paths and feeding behavior, and visual observations of whale behavior and locations from small boats. Together these projects provide a greater understanding of the oceanographic conditions off of Barrow as well as providing opportunities to sample over longer time periods in that region in order to better describe the impact of the strength and magnitude of the wind on upwelling along the Beaufort Shelf and the importance of this mechanism to providing prev on the shelf for the bowhead whale. The ongoing project also complements two other NOPP projects "Circulation, Cross-shelf Exchange, Sea Ice, and Marine Mammal Habitats on the Alaskan Beaufort Sea Shelf" led by R. Pickart and including Stafford and Moore as PIs and "A Comprehensive Modeling Approach Towards Understanding and Prediction of the Alaskan Coastal System Response to Changes in an Ice-diminished Arctic" led by W. Maslowski with J. Cassano and J.J. Walsh as co-PIs. The former project focuses on physical oceanography, upwelling, and bowhead whale distribution in a region further to the east of Barrow using a combination of year-long oceanographic and whale acoustic recorder moorings and field observations. Not only does the work of the Pickart NOPP project together with this project extend the spatial range of observations, field logistics were conducted in collaboration. For example, the Healy cruise that deployed moorings for this project also deployed the moorings for the Pickart NOPP in a very fruitful collaboration between the two projects. Several CTD casts were conducted near the Pickart NOPP moorings during the transit of the 2008 R/V Annika Marie from Barrow to Prudhoe Bay. The latter project applies state-of-the-art regional modeling of sea ice, ocean, atmosphere and ecosystem to provide a system approach to advance the knowledge and predictive capability of the diverse impacts of changing sea ice cover on the biophysical marine environment of coastal Alaska. Hydrography acquired during surveys conducted from the *R/V* Annika Marie has been forwarded to Maslowski for comparison with model output.

#### REFERENCES

Lowry, LF, Sheffield G, George JC. 2004. Bowhead whale feeding in the Alaskan Beaufort Sea, based on stomach contents analyses. J. Cet. Res. Man. 6(3): 215-223.



Longitude (<sup>o</sup>W)

Figure 1. Locations of stations across the shelf and Barrow Canyon near Barrow, AK (blue symbols) and locations (green circles) of moorings deployed along the Beaufort Shelf break during the Healy cruise (easternmost two moorings) and at the edge of Barrow Canyon by the R/V Annika Marie (westernmost mooring).

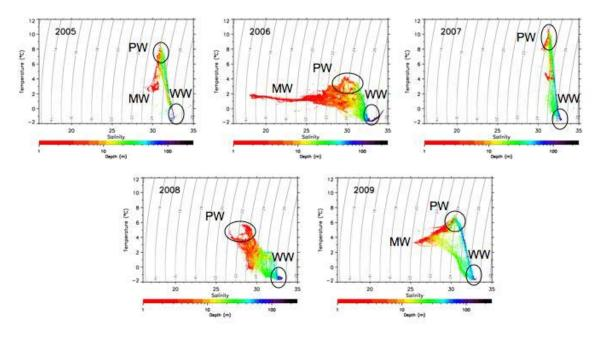


Figure 2. T-S plots of each year's CTD data. Different amounts of Pacific Water (PW), Winter Water (WW), and Meltwater (MW) were present in each year. 2005 and 2007 were very warm, 2006 was very cold and 2008 and 2009 were intermediate in temperature. Curved lines are isopycnals (constant sigma-t). Water depth of each point indicated by color.

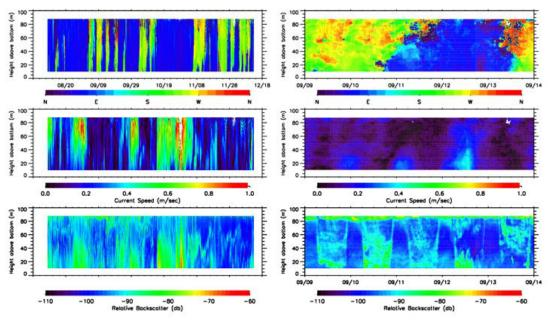


Figure 7. Current direction (top), current speed (middle), and relative acoustic backscatter (bottom) from the ADCP deployed on the year-long mooring at ~71.75°N, 154.48°W in ~100 m of water for the entire record (left) and a five day subsample from September (right). The relative acoustic backscatter from September depicts apparent diel vertical migration of zooplankton.